

Fraxinus sogdiana Bunge forests in Charyn Canyon, Kazakhstan

Ruslan Salmurzauly^{1,2,3,5}, Anar Myrzagaliyeva^{4*}, Serik Irsaliyev⁴, Talant Samarkhanov⁴, Aidyn Orazov^{1,2,4*}, Sabir Nurtazin^{1,2,3}, Mirzakul Altynbek^{1,2,3}, Boltaev Sagynysh^{1,2,3}

1. K.I. Satbayev Kazakh National Research Technical University, Satbaev St. 22, 050043, Almaty, Kazakhstan

2. Department of Biodiversity and Bioresources, Al-Farabi Kazakh National University, al-Farabi Ave. 71, 050040, Almaty, Kazakhstan

3. Sustainability of Ecology And Bioresources, Al-Farabi Kazakh National University, al-Farabi Ave. 71, 050040, Almaty, Kazakhstan

4. Astana International University, Kabanbay Batyr Ave., 8, 010000, Astana, Kazakhstan

5. Space Technologies and Remote Sensing Center, Al-Farabi Kazakh National University, al-Farabi Ave. 71, 050040, Almaty, Kazakhstan

* Corresponding authors' E-mail: an.myrzagaliyeva@gmail.com, orazov_aidyn@mail.ru

ABSTRACT

This research investigates the biodiversity and ecological status of the Fraxinus sogdiana Bunge forests within Charyn Canyon, Kazakhstan, a unique ecosystem known for its high biodiversity and geological significance. Charyn Canyon, stretching for 154 km, contains over 1,500 plant species, 17 of which are listed in the Red Book of Kazakhstan. The relict grove of F. sogdiana occupies over 800 hectares of the 5,000-hectare floodplain area. The study assessed the photosynthetic parameters of Fraxinus L. and Populus L., measuring key indicators such as minimum fluorescence (Fo), variable fluorescence (Fv), maximum fluorescence (Fm), and chlorophyll content (mg m-2). Results show that F. sogdiana exhibited an Fv/Fm ratio of 0.735-0.828, indicating that some individuals are under stress. In contrast, Populus species showed higher photosynthetic efficiency with a maximum Fv/Fm value of 0.834. Floristic analysis revealed a complex plant community with significant species diversity, including xerophytes, mesophytes, and halophytes, indicative of the region's varied ecological zones. Vegetation indices derived from UAV mapping, including NDVI, GNDVI, and OSAVI, further supported these findings, showing higher photosynthetic activity and chlorophyll content in *Populus* than in *Fraxinus*. Correlation analysis between physiological parameters and vegetation indices highlighted significant relationships, particularly between NDVI and photosynthetic efficiency, providing insights into the health of the forest canopy. The study underscores the significant anthropogenic threats to the region, such as deforestation and uncontrolled grazing, accelerating habitat degradation, and reducing genetic diversity. The critical findings of this research underscore the urgent need for conservation efforts and provide a wealth of information that can guide these efforts, enlightening us about the state of these unique ecosystems and the measures needed to preserve them.

Keywords: Biodiversity, Charyn, conservation, *Fraxinus* L., NDVI. Article type: Research Article.

INTRODUCTION

The biological diversity of Kazakhstan's forests is one of the main factors that form a unique habitat for most plant and animal species (Zhang *et al.* 2020), with some endemic and rare species restricted to a specific mountain or isolated canyon terrain (Kubentayev *et al.* 2024). Moreover, Kazakhstan's forest resources provide many ecosystems, such as mountain, steppe, desert, and unique canyon forests, that regulate complex ecological and hydrological cycles and link them with various processes. However, many forest ecosystems in Kazakhstan face several threats, including deforestation, environmental degradation, and uncontrolled grazing, which threaten species diversity (Orazov *et al.* 2021). These threats have significant implications for the existence of plant species

Caspian Journal of Environmental Sciences, Vol. 22 No. 5 pp. 1117-1131 Received: Feb. 08, 2024 Revised: June 24, 2024 Accepted: July 15, 2024 DOI: 10.22124/CJES.2024.8290 © The Author(s) diversity, which are integral and vital components of the complex ecosystems of Kazakhstan and Central Asia. Due to ongoing habitat loss and high anthropogenic pressure, the genetic diversity of most forest plant species in Kazakhstan and Central Asia is declining, making them increasingly vulnerable. This could threaten their availability for the conservation of plant species for commercial and pharmaceutical research, which includes the development of new medicines, agricultural products, and other valuable resources (Imanbayeva et al. 2024). Worldwide, forest plant biodiversity is a critical source of genetic resources for assessing the state of biodiversity in affluent areas of our planet (Orazov et al. 2024; Myrzagaliyeva et al. 2024). The growing demand for increased pastureland and cultivation of various crops highlights the importance of identifying and conserving forest plant biodiversity (Belgica et al. 2024). The current study on the biodiversity status of different forest and forest-steppe areas of Kazakhstan reveals a wide range of medicinal, wild, closely related crop and forage plants found in the forests of Kazakhstan (Zargar et al. 2023; Zeinullina et al. 2023). Sustainable plant collection and deforestation will lead to the destruction of the ecosystem structure and the subsequent reduction in the wealth of the quantity and quality of ecosystems that form complex communities in isolated areas with abundant accumulation of soil and biological reserves (Kaizhakparova 2020; Dar et al. 2022). One such unique area in Kazakhstan is the Charyn Canyon, which is rich in the biological diversity of forest plant species. The canyon is a large geographical object stretching 154 km along the Charyn River, Southeast Kazakhstan. The canyon is part of the Charyn National Park, a natural monument composed of sedimentary rocks, which is about 12 million years old. The height of the steep mountains of the canyon reaches 150-300 masl. The canyon was formed about 25 million years ago in the Tertiary period when there was a large lake in this place. The slopes were formed as a result of both the processes of rock destruction (denudation) and the sedimentation of rocks (marls - white limestone rocks; Sharapkhanova et al. 2024). In the river floodplain, on an area of 5 thousand hectares, there is a relict grove of Fraxinus sogdiana Bunge. Research scientists assume this species grew here 5 million years ago; the grove survived the Ice Age (Aldibekova et al. 2021; Shynybekov et al. 2023). Now, the individuals are 300-400 years old; their trunks are 3-4 times larger than their circumference. The grove is included in the list of natural monuments and under state protection. The plant richness and biodiversity of Charyn Canyon have long supported local communities by providing materials, food, ornamental plants, and medicines. Cultural practices and traditional healing methods highlight the deep bond between residents and local flora. This connection emphasizes the need for conservation, as biodiversity loss disrupts the ecological balance and erodes cultural heritage. Therefore, preserving these plants is critical for their environmental value and continued role in traditional practices and the region's cultural identity. Physiological parameters like photosynthetic activity help assess plant health and resilience in the canyon. We measured Fo, Fv, Fm, and the Fv/Fm ratio to evaluate Photosystem II (PSII) efficiency, focusing on F. sogdiana and Populus L. species. These measurements indicate how well these species cope with environmental stress and anthropogenic pressures. UAV mapping with a multispectral sensor provided a broader view of vegetation health and distribution. Vegetation indices such as NDVI, GNDVI, and OSAVI revealed essential details about vegetation density, canopy conditions, and the effects of deforestation and grazing. The urgency of conservation is highlighted by the fact that many endemic plant species in Kazakhstan's isolated regions, including Charyn Canyon, face extinction. Habitat loss and exploitation are the main threats, underscoring the need for immediate action to prevent further decline. The complex link between environmental challenges and plant biodiversity demands a comprehensive conservation approach. This study aims to investigate and assess the biodiversity of plant species in the Populus grove within Charyn Canyon, focusing on critical species' current status and distribution to emphasize their ecological importance and vulnerability. Understanding these factors is essential for creating effective conservation strategies that preserve these unique species and their cultural significance.

MATERIALS AND METHODS

Study area

The study area is the main central part of the Charyn Canyon within the Charyn Ash Grove, the only location in Kazakhstan where relict Sogdian ash trees, *F. sogdiana* grow. The total area of the grove is about 5,000 hectares, although the ash trees themselves grow on just over 800 hectares. The forest stretches for 22 km. The Charyn River and its tributaries cut through the thicket of trees, creating an incredible landscape. Fig. 1 shows a map of the distribution of the poplar grove. The diversity of the Charyn Canyon flora provides a habitat for various plant species. This natural area has unique vegetation adapted to harsh conditions. About 1,000 species of higher vascular plants belonging to 436 genera and 92 families have been registered on the Charyn State National Park territory.

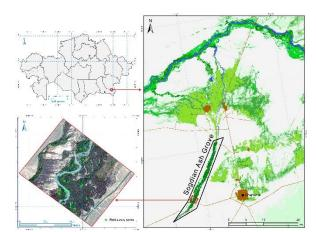


Fig. 1. Map of the location of the Fraxinus sogdiana Bunge grove within the Charyn Canyon (Kazakhstan).

Large taxonomic groups related to the leading ten significant families, include Asteraceae Bercht. & J.Presl, Fabaceae Lindl., Poaceae Barnhart, Brassicaceae Burnett, Rosaceae Juss., Boraginaceae Juss., Lamiaceae Martinov, Chenopodiaceae Burnett, Caryophyllaceae Juss., Scrophulariaceae Juss., Apiaceae Lindl., Ranunculaceae Juss., Liliaceae Juss., Alliaceae Herb. and others. The main ecosystems, which are rich in floristic diversity, are concentrated in the floodplain of the Charyn River and form multi-structural terraces with the dominant tree species, *F. sogdiana* (Sogdian ash). Plant communities growing together with Sogdian ash formed an "ash grove" in the Charyn Canyon National Park, a unique territory within the Charyn Canyon. It is characterized by high, narrow rock spires, columns, and stepped floodplain terraces. These formations have been subject to wind and water erosion for millions of years, resulting in the Ash Grove acquiring its characteristic appearance and stable list of plant species. Although Ash Canyon is primarily a geographical feature, the plant life in this area is typical of the flora found in the Charyn Canyon. This includes plants adapted to the semi-arid and continental climate of Kazakhstan. The climate in the grove is sharply continental. The average annual temperature is about +5 °C; the coldest month is January, -6 °C and the warmest is July, about + 27 °C (Nigmatova *et al.* 2021).

Floristic Analysis

The route reconstruction methods were used to identify the central locations of significant ecosystems and stable plant communities. Large ecosystems can be divided into the following components: aquatic, coastal-aquatic (right-bank and left-bank), tugai-forest, primary floodplain terrace, secondary floodplain terrace, tertiary floodplain terrace, and coastal-mountain (desert). The floristic properties of plants were analyzed using the method of O. V. Smirnova et al. (Shevchenko & Smirnova 2017). In this case, the names of plant species were compared with the "Flora of Kazakhstan" (Pavlov et al. 1961), "Illustrated Identifier" (Goloskokov 1972), "Identifier of Plants of Central Asia" (Khasanov 2015), and the International Index of Electronic Database Names (Croft et al. 1999). The classification of life forms of species included in the population was assessed using the method of I. G. Serebryakov (Serebrjakov 1962). Traditional methods of geobotanical survey use ecological and morphological indicators to describe populations, such as laying out and marking a test plot, filling out a phytocenosis description form, and other basic methods. F. sogdiana individuals were counted by age groups, and their floristic composition was described. The vocabulary of plants was determined according to POWO (POWO 2024). Komarov et al. (2003) method was used to describe ontogenesis. The population type was determined using the S.V. Fedorov method. The following age groups were considered: young individuals (of root or seed origin), virginal (large individuals that have not reached the generative period), and young and adult generative. Seedlings and senile individuals were not identified in the natural population at the time of the study.

Physiological method for assessing the condition of plants

Physiological methods for assessing plant health are based on measuring chlorophyll fluorescence and chlorophyll concentration in leaves. One of the critical parameters is minimum fluorescence (Fo), measured in the dark state when the reaction centers of photosystem II are fully open. It reflects the level of unabsorbed light by chlorophyll. Variable fluorescence (Fv) is calculated as the difference between maximum (Fm) and minimum (Fo) fluorescence, which shows the amount of energy used in photosynthesis (Cendrero-Mateo *et al.* 2016). These

parameters were related using two devices: The first device, the SKM-300, is a compact chlorophyll content meter in plants. The measurement is based on chlorophyll fluorescence. The sensor measures variable fluorescence for wavelengths 735 nm and 700 nm. The chlorophyll content is determined by the ratio of these values, expressed in mg m⁻² with a thickness of + / - 1 mg m⁻². The second device, the OS30p +, is a modulated fluorimeter with a calibrated red actin LED lamp designed to provide automatic measurement of FV / FM parameters and the Strasser protocol OJIP (Opti-Sciences, Inc., 8 Winn Avenue, Hudson NH 03051, USA).

UAV vegetation mapping

By the development of technology, uncrewed aerial vehicles (UAVs) equipped with various optical and laser sensors are widely used to study the spatial distribution of vegetation in forest ecosystems (Tang *et al.* 2015; Torresan *et al.* 2017; Assmann *et al.* 2019; Chehreh *et al.* 2023). The assessment and mapping of the vegetation cover of the Yasenovaya Grove was carried out using an uncrewed aerial vehicle (UAV) with a multispectral sensor from Da-Jiang Innovations (DJI), model: Mavic M3M Enterprise (Kratky & Komarkova 2023). After processing the UAV data in the DJI Terra Pro platform, an ultra-high-resolution aerial photograph (< 5 cm) was obtained in four spectral ranges: green (G) 560 ± 16 nm, red (R) 650 ± 16 nm, red edge (RE) 730 ± 16 nm and near-infrared (NIR) 860 ± 26 nm, covering an area of 275 ha of the Sharyn River floodplain. Spectral indices for assessing the state of vegetation were calculated by mathematical operations between the spectral ranges and are presented in Table 1.

Table 1. Vegetation indices used in this study.

Vegetation Indices	Equation	Reference
Normalized Difference Vegetation Index (NDVI)	(NIR - R) / (NIR + R)	(Rouse et al. 1996)
Green Normalized Difference Vegetation Index (GNDVI)	(NIR - G) / (NIR + G)	(Gitelson et al. 1996)
Optimized Soil Adjusted Vegetation Index (OSAVI)	(NIR - R) / (NIR + R + 0.16)	(Rondeaux et al. 1996)
Chlorophyll Index Red Edge (CIRE)	(NIR – RE) - 1	(Chappelle et al. 1992)
Green Chlorophyll Index (GCI)	(NIR – G) - 1	(Xiao et al. 2014)
Modified Chlorophyll Absorption in Reflectance Index (MCARI)	(RE - R) - 0.2 x (RE - R)	(Haboudane et al. 2004)
Chlorophyll Vegetation Index (CVI)	$(NIR x R) / G^2$	(Vincini et al. 2008)

RESULTS AND DISCUSSION

Floristic analysis of F. sogdiana forests

Large ecosystems can be divided into the following components: aquatic, coastal-aquatic (right-bank and leftbank), tugai-forest, primary-floodplain terrace, secondary floodplain terrace, tertiary floodplain terrace, and coastal-mountain (desert). Various aquatic species represent the marine flora of the Charyn River. The height of the river flow along the pyramid section is 700-750 meters above sea level (masl). The river has a high laminar flow, which, in turn, is not favorable for the formation of talon colonies or bottom water crows. The algology of green water crows is limited. The shrub layer develops well. It is 1.5-2 m high and is closed to one form under the canopy of ash and poplar. The dominants of the shrub layer are Rosa L., Berberis L., etc. In addition to Haloxylon Bunge and Tamarix L., other shrubs are also indicated in the canyon, such as Berberis spp. and Rosa spp., which contribute to the diversity of the plant community. The second shrub line is formed by a dense Tamarix ramosissima Ledeb., Caragana halodendron (Pall.) Dum.Cours. and Berberis iliensis Popov, thinning out towards the center of the riparian forest. The grass cover is rich in species. Closer to the center of the riparian forest, these species of shrubs are replaced by *Rosa iliensis* Chrshan and *R. beggeriana* Schrenk. On the right and left banks woody forms of willow and poplars are abundant, including oleaster, and they turn into ash. The condition is satisfactory, and fallen branches and leaves have formed a dense forest litter. This type of structure makes up the central massif of the riparian forest on the verges of the first floodplain terrace. Olive is a narrowleaved shrub or small tree with silvery leaves and edible fruits. The species composition of poplars builds a diverse complex with various forms, such as the emergence and cultural attacks on both banks and floodplain terraces with transitions within the sea boundaries. Among the riparian forests, several associations can be distinguished. The natural Red Book Populus euphratica Oliv. It was fixed in its presence on the right bank, and Acer tataricum L. was included sparsely. Poplar trees such as Populus diversifolia Oliv. can be found close to water sources, including the Charyn River. They provide the shade and contribute to the overall biodiversity of the territory. The central poplar-ash community is represented by P. nigra f. pyramidalis L., P. thalassica Kom., and its pyramidal form was used as a forestry crop in the eastern direction, forest clearings, and along the banks. The condition is satisfactory. In Charyn, various grasses within this Canyon area, including Stipa L. spp. and Carex L. spp., facilitate herbivores' digestion. The herbaceous layer of plants in the riparian forest is not dense and abundant.

Broadleaf and dark forests formed communities of mesophilic and resistant species. Clematis orientalis L. grows in size on trees and shrubs, forming lianas. Various species of wormwood, including Artemisia turanica Krasch., are adapted to the region's arid conditions. They have silvery-grey leaves and are used as forage plants for herbivores. The grass cover is rich in species and is represented mainly by mesophilic forbs and cereals, particularly boreal Asian flora, which is in the same layer as shrubs. Ruderal species such as Xanthium strumarium L. were observed along the roads and clearings. This area within the canyon is also a wildflower area that blooms during the spring and summer, adding color to the landscape. Some common wildflowers include tulips, irises, and various asters and daisies. On the right bank in the grassy layer, Iris halophila Pall., Glycyrrhiza uralensis Fisch. ex DC., Sophora alopecuroides L., etc., are sporadically found. It would also be worth noting the presence in the flora of the riparian forest of cultivated species of fruit plants Hippophae rhamnoides L., Malus domestica (Suckow) Borkh., and Rubus caesius L. In more shaded and damp places, you can also find mosses and lichens covering stones and tree trunks and several hornbeams Laetiporus sulphureus (Bull.) Murrill, Psathyrella (Fr.) Quel. and Coprinopsis P. Karst. The higher floodplain terraces of the Charyn River differ from the floodplain route in their poor floristic composition. Deserts, turning into screes of the Charyn Canyon, are widespread. Here, desert vegetation is found intrazonally. The most numerous elements of desert vegetation, widespread wormwood deserts with the dominance of Arthrophytum Schrenk, are found. The ecological conditions of rocky-gravelly habitats and the absence of developed soil cover create specific conditions for the settlement of plants here. The vegetation cover of these habitats is highly sparse and never forms a closed cover, and its distribution is uneven. Thus, the Charyn Canyon within the ash grove, located Southeast Kazakhstan, is a unique natural territory known for its inimitable rock formations and distinctive flora. The flora of the Charyn Canyon is adapted to the semi-arid and continental climate of the region, characterized by hot summers and cold winters. During the study, an annotated list of the leading representatives of higher vascular plants was compiled: Elaeagnus angustifolia L., Zygophyllum fabago L., Populus talassica Kom., Glaucium fimbrilligerum Boiss., Malus domestica (Suckow) Borkh., Melilotus officinalis (L.) Lam., Haloxylon ammodendron (C.A. Mey.) Bunge ex Fenzl, Salix purpurea L., Clematis orientalis L., Glycyrrhiza uralensis Fisch. ex DC., Pentanema britannicum (L.) D.Gut.Larr., Rubus caesius L., Clematis orientalis L., Rosa beggeriana Schrenk, Ceratocarpus arenarius L., Hippophae rhamnoides L., Rosa iliensis Chrshan., Nitraria sibirica (DC.) Pall., Centaurea virgata subsp. squarrosa (Willd.) Gugler, Populus alba L., Cynanchum acutum subsp. sibiricum (Willd.) Rech.fil., Elaeagnus angustifolia L., Populus alba L., Peganum harmala L., Berberis iliensis Popov, Caragana halodendron (Pall.) Dum.Cours., Iris halophila Pall., Equisetum ramosissimum Desf., Myricaria bracteata Royle, Haloxylon ammodendron (C.A. Mey.) Bunge ex Fenzl, Sophora alopecuroides L., Reaumuria songarica (Pall.) Maxim., Tamarix ramosissima Ledeb., Xanthium strumarium L., Sophora alopecuroides L., Clematis songorica Bunge, Populus euphratica Olivier, Rosa beggeriana Schrenk, Acer tataricum subsp. semenovii (Regel & Herder) A.E. Murray, Tamarix ramosissima Ledeb., Alhagi pseudalhagi (M.Bieb.) Desv. ex Wangerin, Caragana balchaschensis (Kasn. ex Kom.) Pojark., Oenanthe pleschanka Lepechin, Glaucium elegans Fisch. & C.A. Mey., Reaumuria songarica (Pall.) Maxim., Nanophyton iliense U.P. Pratov, Suaeda physophora Pall. (Table 2). These plant species represent the diverse flora found in the Charyn Canyon and adjacent areas of Kazakhstan, which is characterised by a variety of desert, steppe, and coastal vegetation adapted to the region's semi-arid climate and unique environmental conditions. The floristic composition includes xerophytic and halophytic species characteristic of arid and saline habitats. Most of them are adapted to extreme environmental conditions, such as water shortages and high salt content in the soil. Based on the provided data on the geographical location, family, life form, and ecological group of plants, the following estimates can be made: approximately half of the plants are xerophytes, indicating a significant proportion of arid conditions in this region. This is confirmed by plants such as Anabasis brevifolia C.A. Mey. and Peganum harmala L., which are well adapted to arid conditions. Another significant proportion of plants are mesophytes, requiring moderate moisture. This indicates the presence of areas with more favorable conditions for plants with moderate water requirements, such as Clematis orientalis L. and Sophora alopecuroides L. Halophyte plants such as Sphaerophysa salsula (Pall.) DC. and Sphaerophysa salsula (Pall.) DC. indicates the presence of areas with saline soils. This may indicate the proximity of salt marshes or water bodies with increased mineralization. The presence of hydrophytes such as Rumex hydrolapathum (Scop.) Huds. and Lactuca undulata Ledeb. suggests the presence of humid zones or ponds, although such plants are less common. Herbaceous plants dominate the area (about 50%), indicating a grassy cover and tolerance to various environmental conditions. Shrubs and trees also occupy a significant proportion, indicating complex plant community structures.

Tabla		Main	ZOV	nlont	CD00100
Lanc	4.	Iviaiii	VCV	חומות	species.

			Table 2. Main key plant species.						
latitud longitu e de		Family	Scientific Name	Life form	Environmental group				
43.542	79.282	Amaranthaceae Juss.	Anabasis brevifolia C.A.Mey.	Bush	Xerophyte				
92	73								
43.544	79.281	Amaranthaceae Juss.	Anabasis eriopoda (C.A. Mey.) Benth. ex	Bush	Mesophyte				
22	51	i indiananaceae subb.	Volkens	Dush	Mesophyte				
43.548	79.279	Amaranthaceae Juss.	Ceratocarpus arenarius L.	Herbaceous	Voronhuto				
		Amarantilaceae Juss.	Ceruiocurpus arenarius L.		Xerophyte				
98 12 5 10	88	A d T		plant T	M 1 (
43.540	79.266	Amaranthaceae Juss.	Haloxylon ammodendron (C.A. Mey.) Bunge ex	Tree	Mesophyte				
46	25		Fenzl						
43.519	79.247	Amaranthaceae Juss.	Iljinia regelii (Bunge) Korovin	Herbaceous	Xerophyte				
7	46			plant					
43.544	79.281	Amaranthaceae Juss.	Suaeda dendroides (C.A. Mey.) Moq.	Liana	Xerophyte				
32	47								
43.572	79.297	Amaranthaceae Juss.	Suaeda physophora Pall.	Bush	Xerophyte				
4	9								
43.542	79.283	Apocynaceae Juss.	Cynanchum acutum subsp. sibiricum (Willd.)	Tree	Mesophyte				
66	31	I by	Rech. fil.						
43.519	79.205	Asteraceae Bercht. &	Cancrinia discoidea (Ledeb.) Poljakov ex	Herbaceous	Xerophyte				
49	79.203 7	J.Presl	Tzvelev	plant	recopilyte				
49 43.533	7 79.271				Maganhart				
		Asteraceae Bercht. &	Centaurea virgata subsp. squarrosa (Willd.)	Herbaceous	Mesophyte				
73	92 70 266	J.Presl	Gugler	plant	37 1				
43.540	79.266	Asteraceae Bercht. &	Lactuca tatarica (L.) C.A. Mey.	Bush	Xerophyte				
53	43	J.Presl							
43.54	79.290	Asteraceae Bercht. &	Lactuca undulata Ledeb.	Herbaceous	Hydrophytes				
	93	J.Presl		plant					
43.542	79.283	Asteraceae Bercht. &	Pentanema britannicum (L.) D.Gut.Larr.	Herbaceous	Halophyte				
41	96	J.Presl		plant					
43.524	79.258	Asteraceae Bercht. &	Xanthium strumarium L.	Herbaceous	Mesophyte				
62	86	J.Presl		plant	1 5				
43.511	79.236	Berberidaceae Juss.	Berberis iliensis Popov	Bush	Mesophyte				
5	18			Dubli	mesophyte				
43.555	79.304	Berberidaceae Juss.	Berberis vulgaris L.	Bush	Mesophyte				
		Berbertdaceae Juss.	Berberis valgaris L.	Bush	Mesophyte				
68	99 70 202				X 7 1				
43.519	79.202	Brassicales Bromhead	Lachnoloma lehmannii Bunge	Herbaceous	Xerophyte				
73	92			plant					
43.544	79.281	Capparaceae Juss.	Capparis spinosa var. herbacea (Willd.) Fici	Herbaceous	Mesophyte				
28	48			plant					
43.543	79.286	Caprifoliaceae Juss.	Lonicera iliensis Pojark.	Bush	Mesophyte				
95	83								
43.519	79.203	Convolvulaceae Juss.	Convolvulus fruticosus Pall.	Herbaceous	Mesophyte				
93	49		·	plant					
43.554	79.301	Convolvulaceae Juss.	Convolvulus tragacanthoides Turcz.	Herbaceous	Xerophyte				
43	77	2 511 61 . 4140040 9455.		plant					
43.585	79.308	Cynomoriaceae Endl. ex	Glaucium elegans Fisch. & C.A. Mey.	Parasite	Xerophyte				
		•	Guaciani elegano 13011. & C.A. MEY.	1 arasite	Actophyte				
42 42 5 4 4	04 70.276	Lindl.		TT-sla	Variation				
43.544	79.276	Elaeagnaceae Adans.	Elaeagnus angustifolia L.	Herbaceous	Xerophyte				
02	52	-		plant					
43.523	79.257	Elaeagnaceae Adans.	Hippophae rhamnoides L.	Bush	Mesophyte				
97	81								
43.519	79.204	Ephedraceae Dumort.	Ephedra equisetina Bunge	Bush	Mesophyte				
32	33								
43.543	79.287	Ephedraceae Dumort.	Equisetum ramosissimum Desf.	Herbaceous	Mesophyte				
29	65	-		plant					
43.589	79.312	Fabaceae Lindl.	Caragana balchaschensis (Kasn. ex Kom.)	Herbaceous	Xerophyte				
49	84		Pojark.	plant	······				
43.544	79.280	Fabaceae Lindl.	Caragana halodendron (Pall.) Dum.Cours.	Bush	Halophyte				
	79.280 31	i abaccat Linui.	Caragana natoucharon (1 an.) Duni.Cours.	Dusii	ratophyte				
37 42.554		F1 7' 11			TT 1 1 .				
43.554	79.302	Fabaceae Lindl.	Gleditsia triacanthos L.	Bush	Halophyte				
28	25								
43.547	79.296	Fabaceae Lindl.	Glycyrrhiza uralensis Fisch. ex DC.	Herbaceous	Xerophyte				
75	46			plant					
43.520	79.262	Fabaceae Lindl.	Sophora alopecuroides L.	Bush	Mesophyte				
8	52								

43.542 74	79.283 46	Fabaceae Lindl.	Sphaerophysa salsula (Pall.) DC.	Herbaceous	Halophyte
43.542	79.283	Iridaceae Juss.	Iris halophila var. sogdiana (Bunge) Skeels	plant Bush	Halophyte
3 3.544	42 79.283	Iridaceae Juss.	Iris halophila Pall.	Bush	Mesophyte
)5 3.543	86 79.283	Lamiaceae Martinov	Mentha arvensis L.	Herbaceous	Mesophyte
35 13.546	98 79.290	Nitrariaceae Lindl.	Nitraria sibirica (DC.) Pall.	plant Tree	Mesophyte
31 43.548	59 79.279	Nitrariaceae Lindl.	Peganum harmala L.	Herbaceous	Xerophyte
15 43.453	63 79.268	Oleaceae Hoffmanns. &	Fraxinus sogdiana Bunge	plant Tree	Mesophyte
73 43.519	45 79.202	link Orobanchaceae Vent.	Cistanche salsa (C.A. Mey.) Beck	Parasite	Halophyte
92 43.609	53 79.354	Papaveraceae Juss.	Glaucium fimbrilligerum Boiss.	Herbaceous	Xerophyte
54 13.554	71 79.301	Papaveraceae Juss.	Glaucium squamigerum Kar. & Kir.	plant Herbaceous	Xerophyte
36 43.572	92 79.298 02	Papaveraceae Juss.	Reaumuria songarica (Pall.) Maxim.	plant Herbaceous	Xerophyte
53 43.519 57	02 79.203 71	Plumbaginaceae Juss.	Limonium michelsonii Lincz.	plant Herbaceous	Halophyte
57 43.547 39	71 79.287 61	Polygonaceae Juss.	Rumex hydrolapathum (Scop.) Huds.	plant Herbaceous	Hydrophytes
89 43.549 32	61 79.291 54	Ranunculaceae Juss.	Clematis orientalis L.	plant Liana	Mesophyte
52 13.544 39	54 79.281 24	Ranunculaceae Juss.	Clematis songorica Bunge	Bush	Xerophyte
43.559 26	24 79.306 82	Ranunculaceae Juss.	Ranunculus sceleratus L.	Herbaceous plant	Mesophyte
43.548 78	79.297 3	Rosaceae Juss.	Malus domestica (Suckow) Borkh.	Tree	Mesophyte
43.546 58	79.286 2	Rosaceae Juss.	Rosa beggeriana Schrenk	Tree	Mesophyte
43.544 11	2 79.288 55	Rosaceae Juss.	Rosa iliensis Chrshan.	Bush	Xerophyte
43.542 75	79.283 6	Rosaceae Juss.	Rosa laxa Retz.	Liana	Xerophyte
43.549 3	79.296 98	Rosaceae Juss.	Rubus caesius L.	Bush	Xerophyte
, 43.543 92	79.276 49	Salicaceae Mirb.	Populus alba L.	Tree	Mesophyte
43.520 8	79.262 52	Salicaceae Mirb.	Populus euphratica Olivier	Herbaceous plant	Xerophyte
43.544 13	79.276 52	Salicaceae Mirb.	Populus nigra L.	Bush	Xerophyte
43.542 22	79.284 36	Salicaceae Mirb.	Populus talassica Kom.	Bush	Xerophyte
43.547 52	79.288 97	Salicaceae Mirb.	Salix purpurea L.	Bush	Mesophyte
43.543 96	79.288 55	Sapindaceae Juss.	Acer tataricum subsp. semenovii (Regel & Herder) A.E.Murray	Bush	Halophyte
43.542 3	79.282 81	Solanaceae Juss.	Lycium dasystemum Pojark.	Bush	Mesophyte
, 13.554 14	79.302 14	Tamaricaceae Link.	Myricaria bracteata Royle	Tree	Mesophyte
43.572 53	79.298 02	Tamaricaceae Link.	Nanophyton iliense U.P.Pratov	Bush	Xerophyte
43.534 73	79.417 15	Tamaricaceae Link.	Tamarix ramosissima Ledeb.	Bush	Halophyte
43.542 19	79.284 32	Zygophyllaceae R.Br.	Zygophyllum fabago L.	Herbaceous plant	Mesophyte

Plants are evenly distributed throughout the area, with few clusters. This shows a high level of biodiversity across sites and no single species dominating a particular area. Various environmental conditions characterize the area, including arid, temperate, humid regions and saline soils. This creates a rich biodiversity in which xerophytic and mesophytic plants dominate according to the arid and semi-arid conditions of the area.

Results of physiological parameters (PP) of two large tree species

Fo (Minimum Fluorescence) is the fluorescence level measured in plants in the dark state (i.e., after dark adaptation, when all the main centers of photosystem II are open). It reflects the state of unabsorbed light by chlorophyll. Fv (Variable Fluorescence) is the difference between the maximum and minimum fluorescence (Fv = Fm – Fo). This value indicates a significant level of energy used in the photosynthetic process. Fm (Maximum Fluorescence) is the fluorescence level observed under saturated illumination (when the switched-on centers of photosystem II are entirely closed). This value is associated with plants' high photosynthetic capacity. Fv/Fm (Ratio of Variable to Maximum Fluorescence) indicates the efficiency of photosystem II (PSII). Usually, in healthy plants, this value varies from 0.75 to 0.85. Lower values may cause stress or damage to the photosynthetic apparatus. Fv/Fo: the ratio of variable fluorescence to a minimum; an indicator of the efficiency of PSII's photochemical activity; efficiency indicator of PSII photochemical activity. A lower Fv/Fo value can indicate stress in the plant. The mg m⁻² (Chlorophyll content): the study is carried out in milligrams of chlorophyll per square meter of square leaf. This indicator reflects the pigment's density, which affects the photosynthesis efficiency. The data contains results for two tree species: *Fraxinus* and *Populus*. Table 3 presents values for the following parameters: Fo, Fv, Fm, Fv/m, Fv/o, and mg m⁻², as well as statistics such as mean (mean), standard deviation, minimum values (min), quartiles (25%, 50%, 75%) and maximum values (max).

Table 3. Physiological indices of photosynthetic activity in Fraxinus and Populus species.

Physiological	Fo	Fv	Fm	Fv/m	Fv/o	mg m ⁻²	Fo	Fv	Fm	Fv/m	Fv/o	mg m ⁻²
indicators												
Species	Fraxin	us					Populu	IS				
mean	168.8	636.9	805.8	0.78	3.78	384.7	149.2	625.3	774.5	0.79	4.25	440.1
std	11.4	97.7	98.8	0.02	0.61	38.261	21.4	154.8	156.5	0.06	1.03	77.4
min	156.0	520.0	682.0	0.735	2.78	306.0	118.0	299	479.0	0.624	1.661	332.0
25%	161.0	540.2	717.0	0.768	3.33	371.5	138.0	572.0	715.0	0.803	4.078	370.0
50%	163.5	611.0	789.0	0.786	3.694	395.0	143.0	647.0	785.0	0.821	4.601	446.0
75%	173.2	736.7	898.2	0.809	4.270	408.0	152.0	733.0	885.0	0.828	4.822	503.0
max	193.0	773.0	962.0	0.828	4.831	452.0	185.0	830.0	1015.0	0.834	5.029	535.0

The average values of the photosynthetic parameters (PP) Fo, Fv, and Fm are slightly higher for *Populus* than for Fraxinus. For example, the average Fo value is 149.22 for Populus and 168.83 for Fraxinus. However, the Fraxinus range of values is slightly smaller, indicating more stable results for this species. Populus shows a higher variability of the parameters (higher standard deviation values), indicating more pronounced individual differences between the measured plants than Fraxinus. The average values for the efficiency coefficients Fv/m and Fv/o are higher for *Populus* (0.79 and 4.25) than for *Fraxinus* (0.78 and 3.78). This may indicate that *Populus* has a slightly higher efficiency of energy use during photosynthetic processes. Table 3 shows that *Fraxinus* has a higher standard deviation for specific photosynthetic parameters, suggesting a more comprehensive range of values and variability among individual plants than Populus. For example, the standard deviation for Fraxinus in parameters such as Fv (97.7) and Fm (98.8) is relatively high compared to Populus (Fv: 154.8, Fm: 156.5). This indicates that while Fraxinus has generally stable average values, there is still considerable individual variation within the species. Thus, contrary to the initial interpretation, *Populus* appears to have slightly less variability in specific parameters, potentially indicating more consistent performance across the measured samples. This revised perspective suggests that while Populus may demonstrate a marginally higher average photosynthetic efficiency, Fraxinus exhibits broader variability, which could imply adaptation to a range of conditions or individual plant responses. The average chlorophyll mass per unit leaf area in *Populus* is 440.11 mg m⁻², significantly higher than that of Fraxinus, which is 384.78 mg m². This may indicate that *Populus* leaves contain more chlorophyll, which may affect the photosynthesis rate. The scatter of chlorophyll mass values (standard deviation) is also higher in Populus than in Fraxinus, indicating a more comprehensive range of values in this species. Populus shows higher average values for most photosynthetic parameters, which may indicate a better adaptation of this species to the

measurement conditions or its higher photosynthetic activity. On the other hand, *Fraxinus* shows more stable results and minor fluctuations in photosynthesis parameters among the studied samples.

UAV mapping results

A representative aerial mapping area of 275 hectares covers the characteristic landscapes typical of an ash grove in the Sharyn River's floodplain zone. The vegetation conditions, including the dominant tree species, *Fraxinus* and *Populus*, were studied using proven vegetative indices: NDVI, GNDVI, OSAVI, CIRE, GCI, MCARI, and CVI (Fig. 2)

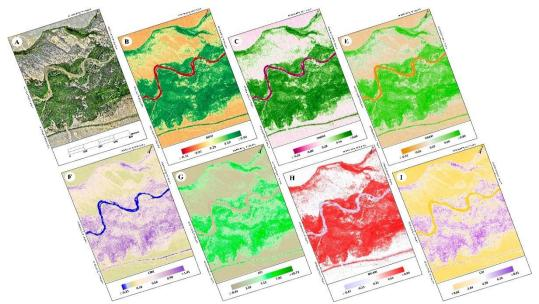


Fig. 2. VI calculation results of Charyn Ash Grove region; A. Ortho mosaic RGB; B. NDVI; C. GNDVI; E. OSAVI; F. CIRE; G. GCI; H. MCARI; I. CVI.

Each vegetation index we selected has advantages and disadvantages in the conditions of complex relief and vegetation cover of forest areas. The most popular index, NDVI, is well suited for a general assessment of vegetation density, especially over large areas, and its adaptability makes it a versatile tool. However, it can be influenced by soil background. In contrast, OSAVI is less affected by soil, enhancing its adaptability and making it a reliable alternative in various conditions (Kleinsmann *et al.* 2023). GNDVI, CIRE, and GCI provide a more accurate assessment of chlorophyll content and photosynthetic activity, which makes them useful for studying the health of forests with a high green mass (Saravia *et al.* 2022). CVI and MCARI provide high accuracy in assessing photosynthetic activity, especially in complex forest ecosystems (Kurbanov *et al.* 2021). The VI statistics for two dominant tree species (*Fraxinus* and *Populus*) show differences in favor of *Populus* in the mean values, while the maximum VI values are predominantly higher for *Fraxinus*. For instance, the average values of the studied vegetation indices, except for CIRE, were 30% higher in *Populus*, while the maximum values in this species were 14% lower than in *Fraxinus* (Table 4). The observed differences in VI values between the two species are probably due to their biological and morphological adaptations to the environment. *Populus* is more adapted to rapid growth and prefers low terraces by the increased moisture levels. At the same time, *F. sogdiana* can live on medium and high terraces, demonstrating high resistance to stress conditions.

Correlation of VI and PP

Pearson correlation analysis was used to assess the linear relationship between vegetation indices (VI) and physiological parameters (PP; Schober *et al.* 2018). Physiological parameters measured in the field and VI values calculated using UAV data show similar trends, which require further confirmation through correlation analysis. A strong positive correlation is observed within VI: NDVI - OSAVI (r = 0.95) and MCARI - OSAVI (r = 0.96) with a significance value of p < 0.0001. All VI have a positive relationship with each other, with an average value of r = 0.85 (p = 0.005). The correlation between PP values is different, if, between variable fluorescence (Fv) and maximum fluorescence (Fm), a high correlation is observed with a value of r = 0.99 (p < 0.0001). At the same

time, the minimum fluorescence (Fo) shows an absolute negative correlation with PP: Fv/o (r = -0.46), Fv/m (r = -0.44), and chlorophyll content mg m⁻² (r = -0.27) with a medium degree of significance (p = 0.08) (Fig. 3A).

VI	NDV I	GND VI	OSA VI	CVI	MCA RI	GCI	CIR E	NDV I	GND VI	OSA VI	CVI	MCA RI	GCI	CIR E	
Speci es	Fraxinus								Populus						
Min	0.10 8	0.194	0.108	1.03 2	-0.125	0.48 0	- 0.09 9	- 0.04 1	0.006	-0.041	0.96 2	-0.280	0.01 2	- 0.07 7	
Max	0.95 5	0.931	0.955	21.6 1	0.952	26.7 6	3.34 3	0.94 7	0.920	0.947	16.9 2	0.955	22.9 6	2.56 1	
Mean	0.73 1	0.683	0.731	4.56 2	0.738	4.75 4	0.77 8	0.82 2	0.738	0.822	4.58 4	0.854	6.17 1	0.73 1	
Std	0.10 1	0.083	0.101	1.31 6	0.113	1.86 1	0.25 4	0.05 6	0.069	0.056	1.39 9	0.042	2.19 4	0.26 4	

Table 4. Vegetation indices values (min, max, and mean) of Fraxinus and Populus species.

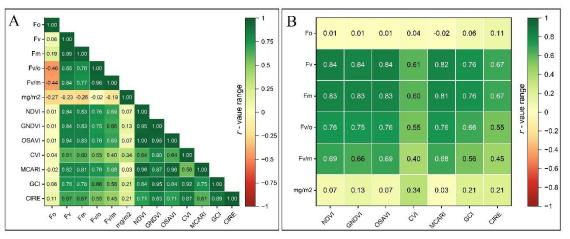


Fig. 3. Correlation matrix: A. for all 13 variables; B. between PP and VV. The value of the correlation coefficient *r* represents the direction and strength of the linear relationship between the input and output feature, which range from -1 to +1, and the corresponding color is from green to red).

The interdependence between individual PP and VI indices is of greater interest to our study. The obtained results of the correlation matrix show predominantly positive values, although Fo and chlorophyll content indices (mg m⁻²) exhibit a negative or no relationship with the vegetative index. Fv and Fm show an excellent linear relationship with VI parameters: NDVI, GNDVI, OSAVI, and MCARI with an average value of r = 0.83 (p < 0.0001), while the correlation between the CVI, GCI, and CIRE indices was significant (r = 0.83; p < 0.005; Fig. 3B). Thus, the physiological parameters and vegetation indices demonstrate predominantly positive relationships, which makes them practical tools for monitoring plant health. However, the weak correlation of chlorophyll content (mg m⁻²) with fluorescence parameters and vegetation indices underscores the need for additional parameters, highlighting the importance of further research for an accurate assessment of the physiological state of plants.

DISCUSSION

Research in other parts of Central Asia, such as Turkmenistan and Uzbekistan, also highlights the importance of conserving rainforests to maintain regional biodiversity. In these regions, forests provide genetic resources for various species adapted to extreme climatic conditions and play an essential role in stabilizing ecosystems. Our study supports this, which shows that *Fraxinus* forests support a wide range of flora and fauna, from rare plants to animals, making them essential for maintaining ecosystem connections. Fraxinus stress observed in *Fraxinus* is high anthropogenic pressure, including uncontrolled logging and grazing. These factors contribute to habitat degradation and a decrease in the genetic diversity of rare plant species. Continuation of these processes may lead to a further reduction in the area of the relict forest and the loss of many species adapted to the isolated conditions of the Charyn Canyon. This is also confirmed by studies in other regions where anthropogenic impacts lead to

decreased biodiversity and degraded ecosystems (Orazov *et al.* 2022; Koblanova *et al.* 2024). A study of the biodiversity of *Fraxinus* forests in the Charyn Canyon showed significant differences in the state of populations against anthropogenic factors. Photosynthetic activity parameters indicate the stability of photosynthesis in *Fraxinus*, but the Fv/Fm coefficient variation from 0.735 to 0.828 indicates stress in individuals. For *Populus*, this indicator was higher, up to 0.834, which means better adaptation of this species to the environment.

These data are consistent with previous studies, where *Populus* also showed higher photosynthetic efficiency under stress conditions such as drought and anthropogenic impact. Charyn Canyon is a unique ecosystem with over 1,500 plant species, of which 17 are listed in the Red Book of Kazakhstan. This emphasizes the importance of preserving this region to maintain biodiversity. Our study confirms that the Fraxinus relict grove, which covers approximately 800 hectares of the 5,000-hectare area, is vital in maintaining ecosystem processes and species diversity, providing habitat for various other plants and animals. The study also found that 62 animal species, including rare species such as the bearded vulture and golden eagle, inhabit the area, demonstrating the close relationship between the region's plant and animal life (Cendrero-Mateo et al. 2016). Thus, the biological diversity of the Charyn Canyon, including its rare and endemic species, is under threat due to the destructive impact of human activities. Essential measures to protect relict forests, such as enhanced conservation and restoration of ecosystems, are needed to prevent the loss of this unique biodiversity. The introduction of sustainable natural resource management programs and improved monitoring of ecosystem conditions will contribute to the conservation of the Fraxinus forests and the entire biodiversity of the region. Thus, our results confirm the importance of preserving F. sogdiana forests as a critical element for maintaining ecosystem stability and biodiversity of the Charyn Canyon. These measures will also help protect critical genetic resources for future ecology, agriculture, and pharmaceutical research, making protecting these forests a priority for the region. The findings of this study provide a detailed insight into the physiological health and ecological status of the Fraxinus forests in the Charyn Canyon. The photosynthetic parameters measured, including minimum fluorescence (Fo), variable fluorescence (Fv), and maximum fluorescence (Fm), revealed notable differences between Fraxinus and *Populus* species in their ability to adapt to environmental stress.

The higher variability in the photosynthetic parameters of *Populus*, as indicated by the more significant standard deviation for Fv (154.8 for Populus vs 97.7 for Fraxinus), suggests that this species is more responsive to environmental changes. At the same time, F. sogdiana shows more stable but potentially less adaptable photosynthetic performance. The UAV-based vegetation mapping also provided valuable spatial data. NDVI (Normalized Difference Vegetation Index) values ranged from 0.108 to 0.955 for Fraxinus, with an average value of 0.731, indicating moderate vegetation density. For Populus, NDVI values ranged from -0.041 to 0.947, with an average value of 0.822, reflecting a generally healthier and denser canopy. This difference was consistent across other indices, such as GNDVI and OSAVI, where Populus consistently outperformed Fraxinus, with average values of 0.738 and 0.731, respectively, compared to 0.683 and 0.731 for F. sogdiana. The correlation analysis between vegetation indices and physiological parameters further supports the close relationship between photosynthetic efficiency and vegetation health. For instance, NDVI and OSAVI were strongly correlated with Fv and Fm, with correlation coefficients of 0.95 and 0.96, respectively (p < 0.0001). This high correlation highlights the potential of using UAV-based vegetation indices as reliable physiological health indicators, allowing for efficient large-scale monitoring of forest conditions (Torresan et al. 2017). The study's results also highlighted the significant anthropogenic threats facing the *Fraxinus* forests. Uncontrolled grazing and illegal logging have led to habitat degradation, contributing to the stress observed in Fraxinus populations. The absence of younger generative individuals in the population points to a lack of natural regeneration, which could have severe long-term consequences for the survival of this relict species. Environmental scientists, conservationists, and policymakers must intervene and prevent further forest degradation, thereby preserving its genetic diversity and ecosystem stability. Conservation efforts should focus on reducing human impact, mainly through regulating grazing and preventing illegal logging.

Additionally, restoration efforts, such as the reforestation of degraded areas and the protection of critical habitats, are essential for ensuring the long-term health of the *Fraxinus* forests. The data from UAV mapping and physiological assessments provide a strong foundation for developing targeted conservation strategies. In conclusion, the *Fraxinus* forests in the Charyn Canyon represent a crucial ecological and cultural resource but are under significant threat. The physiological and UAV-based data collected in this study reveal the extent of environmental stress on these forests and underscore the need for immediate conservation measures. Advanced

technologies, such as UAV mapping and traditional physiological assessments, offer a comprehensive approach to monitoring and protecting this unique ecosystem. By integrating these methods, we can develop more effective strategies for preserving the biodiversity of the Charyn Canyon for future generations.

CONCLUSION

The *Fraxinus* forests of Charyn Canyon represent a vital component of Kazakhstan's biodiversity, crucial in maintaining regional ecological balance. This study has highlighted the significance of these relict forests for their environmental and historical value and their ability to support diverse plant and animal species, including endangered species. Physiological measurements carried out, such as Fo, Fv, Fm, and Fv/Fm, revealed that while the photosynthetic activity of *Fraxinus* is generally stable, some individuals are experiencing stress, with Fv/Fm ratios ranging from 0.735 to 0.828. In contrast, *Populus* species showed a higher Fv/Fm ratio of up to 0.834, indicating a better adaptation to environmental stress.

The UAV-based vegetation mapping further supported these findings, showing that *Populus* consistently exhibited higher vegetation indices, such as NDVI and GNDVI, than *Fraxinus*. These differences reflect the canopy's overall health and *Populus* resilience under the same environmental conditions. However, the unique role of *Fraxinus* as a relict species makes it irreplaceable in the region's ecosystem. The primary threats to these forests, including deforestation and uncontrolled grazing, are accelerating habitat degradation and reducing genetic diversity. The *Fraxinus*'s lack of natural regeneration severely threatens the species' long-term survival, particularly the absence of younger generative individuals. Immediate conservation actions are essential to preserving these ecosystems. Measures should include stricter grazing regulation, prevention of illegal logging, and active restoration efforts, such as reforestation and physiological assessments, will allow for more effective management strategies. In conclusion, the *Fraxinus* forests of Charyn Canyon are ecologically and culturally significant and represent a critical resource for maintaining biodiversity in Central Asia. Preserving these forests is essential for protecting rare species and ensuring ecological stability for future generations. The findings from this study provide a strong foundation for developing targeted conservation strategies that will help safeguard these unique ecosystems.

ACKNOWLEDGEMENTS

The team of authors expresses gratitude to the Charyn National Nature Park staff.

FINANCING

These studies were carried out within the framework of the project of the Science Committee of the Ministry of Higher Education and Science of the Republic of Kazakhstan AP19576584, "Comprehensive study, development of a system of monitoring and sustainable management of riparian ecosystems of floodplain and delta areas of the Ile and Sharyna rivers."

Abbreviations: CIRE – Chlorophyll Index Red Edge, used for precise chlorophyll measurement. CVI – Chlorophyll Vegetation Index estimates overall chlorophyll and photosynthetic activity. Fm – Maximum fluorescence is observed under saturated illumination when PSII is closed, indicating potential fluorescence output. Fo – Minimum fluorescence, measured in the dark-adapted state when PSII reaction centres are open, reflecting baseline fluorescence. Fv – Variable fluorescence, calculated as the difference between maximum (Fm) and minimum fluorescence (Fo), representing energy available for photosynthesis. Fv/Fm – Ratio of variable to maximum fluorescence, indicating PSII efficiency. Fv/Fo – Ratio of variable to minimum fluorescence, indicating PSII efficiency. Fv/Fo – Ratio of variable to minimum fluorescence, indicating PSII efficiency. Fv/Fo – Ratio of variable to minimum fluorescence, indicating PSII efficiency in converting light to chemical energy. GCI – Green Chlorophyll Index, estimates vegetation chlorophyll. GNDVI – Green Normalized Difference Vegetation Index, sensitive to chlorophyll content. Mg/m² – Milligrams of chlorophyll per square meter, indicating leaf chlorophyll in dense vegetation. NDVI – Normalized Difference Vegetation Index, calculated as (NIR - Red) / (NIR + Red), used to assess vegetation health. OSAVI – Optimized Soil Adjusted Vegetation Index, reduces soil influence in vegetation assessments. PSII – Photosystem II, a critical photosynthetic complex that absorbs light and drives electron transport. UAV – uncrewed aerial vehicle.

REFERENCES

- Aldibekova, A, Sultanova, B, Aksoy, A & Kurmanbayeva, M 2021, Comparative study of root, stem, and leaf anatomy of young Sogdian ash trees (*Fraxinus sogdiana* Bunge) growing in river valleys of the Sharyn State National Park. *International Journal of Biological Chemistry*, 14: 80-89, DOI: 10.26577/ijbch.2021.v14. i1.08.
- Assmann, JJ, Kerby, JT, Cunliffe, AM & Myers Smith, IH 2019, Vegetation monitoring using multispectral sensors — best practices and lessons learned from high latitudes. *Journal of Unmanned Vehicle Systems*, 7: 54-75, DOI: 10.1139/JUVS-2018-0018.
- Belgica, THR, Suba, MD & Alejandro, GJD 2024, Botanical assessment and conservation status of medicinal plants in mountain range of Malinao Albay, Philippines. *Biodiversitas*, 25. DOI: 10.13057/biodiv/d250409.
- Cendrero Mateo, MP, Moran, MS, Papuga, SA, et al. 2016, Plant chlorophyll fluorescence: active and passive measurements at canopy and leaf scales with different nitrogen treatments. *Journal of Experimental Botany*, 67: 275-286, DOI: 10.1093/jxb/erv456.
- Chappelle, EW, Kim, MS & McMurtrey, JE 1992, Ratio analysis of reflectance spectra (RARS): An algorithm for the remote estimation of the concentrations of chlorophyll A, chlorophyll B, and carotenoids in soybean leaves. *Remote Sensing of Environment*, 39: 239-247, DOI: 10.1016/0034-4257(92)90089-3.
- Chehreh, B, Moutinho, A & Viegas, C 2023, Latest trends on tree classification and segmentation using UAV data: A review of agroforestry applications. *Remote Sensing*, 15:2263. DOI: 10.3390/rs15092263.
- Croft, J, Cross, N, Hinchcliffe, S, *et al.* 1999, Plant names for the 21st century: The international plant names index, a distributed data source of general accessibility. *Taxon*, 48: 317-324. DOI: 10.2307/1224436.
- Dar, SA, Nabi, M, Dar, SA & Ahmad, WS 2022, Influence of anthropogenic activities on the diversity of forest ecosystems. In: Towards sustainable natural resources: Monitoring and managing ecosystem biodiversity. Cham: Springer International Publishing, pp. 33-49, DOI: 10.1007/978-3-031-06443-2_3.
- Gitelson, AA, Kaufman, YJ & Merzlyak, MN 1996, Use of a green channel in remote sensing of global vegetation from EOS-MODIS. *Remote Sensing of Environment*, 58: 289-298, DOI: 10.1016/S0034-4257(96)00072-7.
- Goloskokov, VP, ed. 1972, An illustrated guide to plants of kazakhstan. 2nd ed. [Publisher not provided].
- Haboudane, D, Miller, JR, Pattey, E, et al. 2004, Hyperspectral vegetation indices and novel algorithms for predicting green LAI of crop canopies: modeling and validation in the context of precision agriculture. *Remote Sensing of Environment*, 90: 337-352, DOI: 10.1016/J.RSE.2003.12.013.
- Imanbayeva, A, Duisenova, N, Orazov, A, et al. 2024, Study of the floristic, morphological, and genetic (atpFatpH, ITS, matK, psbK-psbI, rbcL, trnH-psbA) differences in *Crataegus ambigua populations* in Mangistau (Kazakhstan). *Plants*, 13: 1591. DOI: 10.3390/plants13121591.
- Imanbayeva, A, Mukhtubayeva, S, Adamzhanova, Z, Duisenova, N, Zharassova, D, Lukmanov, A & Aidyn, O 2024, Phylogenetic analysis of the relict species *Dryopteris filix-mas* (L.) Schott. by the chloroplast gene (rbcL) and features of modern ontogenesis on the Mangistau Peninsula, Kazakhstan. *Caspian Journal of Environmental Sciences*, 22: 849-860. DOI: 10.22124/cjes.2024.8137.
- Kaizhakparova, AB 2020, Legislation and development of legislation in the sphere of specially protected natural areas of the Republic of Kazakhstan. *Bulletin of the Institute of Legislative power of the Republic of Kazakhstan*, 3: 61. DOI: 10.26577/ijbch.2020.v3.i1.02.
- Khasanov, FO 2015, Identifier of plants of Central Asia. Tashkent: Fan.
- Kleinsmann, J, Verbesselt, J & Kooistra, L 2023, Monitoring individual tree phenology in a multi-species forest using high-resolution UAV images. *Remote Sensing*, 15: 3599. DOI: 10.3390/rs15143599.
- Koblanova, S, Mukhtubayeva, S & Kakimzhanova, A *et al.* 2024, Diversity of birch and alder forests in the Kostanay region of Kazakhstan. *Forests*, 15: 1680. DOI: 10.3390/f15101680.
- Komarov, AS, Palenova, MM, Smirnova, OV 2003, The concept of discrete description of plant ontogenesis and cellular automata models of plant populations. 170: 427-439 https://doi.org/10.1016/S0304-3800(03)00243-6
- Kratky, M & Komarkova, J 2023, Evaluating the use of very high-resolution RGB imagery from UAV for vegetation classification. Proceedings of IDT Conference, Zilina, pp. 51-56. DOI: 10.1109/IDT59031. 2023.10194395.
- Kubentayev, SA, Alibekov, DT & Perezhogin, YV, *et al.* 2024, Revised checklist of endemic vascular plants of Kazakhstan. *PhytoKeys*, 238: 241. DOI: 10.3897/phytokeys.238.114475.

- Kurbanov, R & Zakharova, N 2021, Justification and selection of vegetation indices to determine the early soybeans readiness for harvesting. E3S Web of Conferences 273. DOI: 10.1051/E3SCONF/202127301008.
- Myrzagaliyeva, A, Irsaliyev, S, Tustubayeva, S, Samarkhanov, T, Orazov, A & Alemseitova, Z 2024, Natural resources of Rhaponticum carthamoides in the Tarbagatai State National Nature Park. *Diversity*, 16: 676. DOI: 10.3390/d16110676.
- Nigmatova, S, Zhamangara, A, Bayshashov, B *et al.* 2021, Canyons of the charyn river (Southeast Kazakhstan): Geological history and geotourism. *Geojournal of Tourism and Geosites*, 34: 102-111, DOI: 10.30892/gtg.34114-625.
- Orazov, A, Myrzagaliyeva, A, Mukhitdinov, N *et al.* 2022, Callus induction with 6-BAP and IBA to preserve *Prunus ledebouriana* (Rosaceae), an endemic plant of Altai and Tarbagatai, East Kazakhstan. *Biodiversitas*, 23, DOI: 10.13057/biodiv/d230645.
- Orazov, A, Tustubayeva, S, Alemseytova, J, *et al.* 2021, Flora accompanying *Prunus ledebouriana* (Schltdl.) YY Yao in the Tarbagatai State National Park in Kazakhstan. *International Journal of Biological Chemistry*, 14: 21-34, DOI: 10.26577/ijbch.2021.v14.i1.02
- Orazov, A, Yermagambetova, M & Myrzagaliyeva, A *et al.* 2024, Plant height variation and genetic diversity between Prunus ledebouriana (Schlecht.) YY Yao and Prunus tenella Batsch based on using SSR markers in East Kazakhstan. *PeerJ*, 12: e16735. DOI: 10.7717/peerj.16735.
- Pavlov, NB 1961, Flora Kazahstana [Flora of Kazakhstan]. Vol. 4. Academy of Sciences of the Kazakh SSR.
- POWO 2024. Plants of the World Online. Facilitated by the Royal Botanic Gardens, Kew. Available at: http://www.plantsoftheworldonline.org.
- Rondeaux, G, Steven, M & Baret, F 1996, Optimization of soil-adjusted vegetation indices. *Remote Sensing of Environment*, 55: 95–107, DOI: 10.1016/0034-4257(95)00186-7.
- Rouse, JW, Haas, RH, Schell, JA & Deering, DW 1973, Monitoring vegetation systems in the great plains with ERTS. *Remote Sensingcenter*, 351, 309–317.
- Gitelson, AA, Kaufman, YJ & Merzlyak, MN 1996, Use of a green channel in remote sensing of global vegetation from EOS-MODIS. *Remote Sensing of Environment*, 58: 289-298, DOI: https://doi.org/10.1016/ S0034-4257(96) 00072-7.
- Saravia, D, Salazar, W & Valqui Valqui, L *et al.* 2022, Yield predictions of four hybrids of maize (*Zea mays*) using multispectral images obtained from UAV in the coast of Peru. *Agronomy*, 12. DOI: 10.3390/agronomy12112630/S1.
- Schober, P & Schwarte, LA 2018, Correlation coefficients: Appropriate use and interpretation. *Anesthesia & Analgesia*, 126: 1763-1768, DOI: 10.1213/ANE.00000000002864.
- Serebrjakov, IG 1962, Ekologicheskaia morfologiia rastenii (Ecological Morphology of Plants). Moscow: Vysshaia shkola.
- Sharapkhanova, ZM, Lyy, YF & Yegemberdiyeva, KB 2024, Assessment and mapping of the mudflow phenomena intensity in Charyn State National Natural Park. *Geojournal of Tourism and Geosites*, 55: 1148-1155. DOI: 10.30892/gtg.55315-1287.
- Shevchenko, NE & Smirnova, OV 2017, Refugia for the floristic diversity of Northern Ural dark conifer forests as markers of natural vegetation of the eastern European Taiga. *Russian Journal of Ecology*, 48: 212-218. DOI: 10.1134/S1067413617030183.
- Shynybekov, MK, Abayeva, KT, Rakymbekov, ZK *et al.* 2023, Study of natural regeneration of Sogdian ash (*Fraxinus sogdiana* Bunge) and silvicultural measures to promote it in the Sharyn river floodplain of Almaty region. DOI: 10.21203/rs.3.rs-1509826/v1.
- Tang, L & Shao, G 2015, Drone remote sensing for forestry research and practices. *Journal of Forestry Research*, 26: 791–797. DOI: 10.1007/s11676-015-0088-y.
- Torresan, C, Berton, A, Carotenuto, F *et al.* 2017, Forestry applications of UAVs in Europe: A review. *International Journal of Remote Sensing*, 38: 2427–2447. DOI: 10.1080/01431161.2016.1252477.
- Vincini, M, Frazzi, E & D'Alessio, P 2008, A broad-band leaf chlorophyll vegetation index at the canopy scale. *Precision Agriculture*, 9: 303–319. DOI: 10.1007/s11119-008-9075-z.
- Xiao, H, Chen, XW, Yang, ZY et al. 2014, Vegetation index estimation by chlorophyll content of grassland based on spectral analysis. Spectroscopy and Spectral Analysis, 34: 3075–3078. DOI: 10.3964/j.issn.1000-0593(2014)11-3075-04.

- Zargar, M, Dyussibayeva, E, Orazov, A *et al.* 2023, Microsatellite-based genetic diversity analysis and population structure of Proso Millet (Panicum miliaceum L.) in Kazakhstan. *Agronomy*, 13: 2514. DOI: 10.3390/agronomy13102514.
- Zeinullina, A, Zargar, M, Dyussibayeva, E *et al.* 2023, Agro-morphological traits and molecular diversity of Proso Millet (*Panicum miliaceum* L.) affected by various colchicine treatments. *Agronomy*, 13: 2973. DOI: 10.3390/agronomy13122973.
- Zhang, Y, Zhang, D, Li, W *et al.* 2020, Characteristics and utilization of plant diversity and resources in Central Asia. *Regional Sustainability*, 1: 1-10. DOI: 10.1016/j.regsus.2020.08.001.

ibliographic information of this paper for citing:

Salmurzauly, R, Myrzagaliyeva, A, Irsaliyev, S, Samarkhanov, T, Orazov, A, Nurtazin, S, Altynbek, M, Sagynysh, B 2024, *Fraxinus sogdiana* Bunge forests in Charyn Canyon, Kazakhstan, Caspian Journal of Environmental Sciences, 22: 1117-1131.

Copyright © 2024